

ANALYSIS OF ADDITIONAL SOURCES OF WOOD FUEL IN UKRAINE

UABio Position Paper N 15

Tetiana Zheliezna, Anatolii Bashtovyi, Georgii Geletukha

April 01, 2016

Publication at www.uabio.org: 01.04.2016
The publication is available at: www.uabio.org/activity/uabio-analytics
Responses and comments: geletukha@uabio.org

ACKNOWLEDGEMENT

The authors are very grateful to *Oleksandr Diachenko* for providing materials and consultations on all the sections of the Position Paper, and to *Andrii Bilous* for his valuable consultations and materials regarding dead wood in Ukraine. This greatly improved quality of the final version of the Position Paper.

Content

Introduction	4
General description of selected types of protection forests in Ukraine	4
Current state of the shelterbelt forests in Ukraine. Existing problems and possible ways to	tackle
them	6
Recommendations for the renewal and reconstruction of shelterbelt forests in Ukraine	12
Ideas for the implementation of a pilot project in Mykolaiv oblast	14
Forest plantations alongside of motor roads and railways	16
Dead-wood	20
Conclusions	23
Annex 1. Constructions of shelter forests	26
Abbreviations	27
Previous publications by UABio	27

Introduction

Wood biomass traditionally has been widely used in Ukraine for energy production. Before, it was fuelwood used in ovens and domestic boilers. Recently, a great deal of foreign and domestic equipment for the combustion of wood chips, wood pellets and briquettes has been introduced in the country. Demand for wood fuel is growing, while the potential of wood biomass is rather limited, about 2 Mtce/yr (felling residues, wood processing waste, and fuelwood). *Position Paper 15* of the Bioenergy Association of Ukraine analyzes possibility of obtaining wood fuel from such additional sources as shelterbelt forests, shelter forests along motor roads and railways, and also dead wood.

General description of selected types of protection forests in Ukraine

According to the existing legislation of Ukraine, forests are divided into the following *types* depending on their main role¹: 1) forests of nature protection, scientific, historical and cultural purposes; 2) recreation and sanitation forests; 3) protection forests; 4) production forests.

Protection forests are forest plots that protect natural environment and objects form the negative influence of natural and anthropogenic factors, including:

forest belts of linear type: shelterbelt forests, state forest shelter-belts, forest belts along settlements;

forest plots (forest belts) situated along canals, railways and motor roads;

forest plots (*forest belts*) situated along both sides of highways; the area of **250** m width is excluded from the production forests.





Fig. 1. Shelterbelt forests

Main felling is allowed in the protection forests along highways and in the protection forests of up to 100 ha area². Within these forests, there may be *special protection* forest plots, for which only restricted forest exploitation is allowed.

¹ CMU Resolution «On approval of the Order for diving forests into types and identifying special protection forest plots" (№ 733 of 16.05.2007, amended) http://zakon2.rada.gov.ua/laws/show/733-2007-%D0%BF

² CMU Resolution «On settling matters regarding special use of forest resources»

According to the Law of Ukraine «On natural environmental protection»³ (Article 60), shelterbelt forests are under *special protection* as natural complexes of high ecology value for keeping favorable environment, preventing and stabilizing negative natural phenomena.

According to the Forest Code of Ukraine⁴ (Article 4), *forest resources* include forest plots and *forest shelter-belts of linear type* provided that their area is over *0.1 ha*. Forest belt of less than 0.1 ha may be considered as a group of trees and shrubs on agricultural land and classified as a separate specific object on the land of agricultural purpose.

According to the Land Code of Ukraine⁵ (Article 22), shelterbelt forests and other protection plantation (except for those referred to lands of forestry purpose) belong to lands of *agricultural purpose* but are *not agricultural lands*. Shelterbelt forests and other protection plantations may be handed over to the *ownership* of citizens, agricultural enterprises, companies and organizations created by former employees of state communal agricultural enterprises, companies and organizations (Article 25).

It should be noted that *draft law №* 4296⁶ of 23.03.2016 suggests the following additions:

to the Land Code of Ukraine:

Land of forest management purposes do not include land under the linear protection plantations except for those passed forestry sector for the use.

to the Forest Code of Ukraine:

Determining the land type for the linear protection plantations based on their end use can be done according to the land related legislation by local authorities which pass the land to ownership or use and create objects of nature protection and historical-cultural purpose.

It is important taking into account an uncertain legal status of shelterbelt forests that will be described below.

^{(№ 761} of 23.05.2007, amended) http://zakon2.rada.gov.ua/laws/show/761-2007-%D0%BF

³ Law of Ukraine "On Natural Environmental Protection" (№ 1264-XII of 25.06.1991, amended) http://zakon0.rada.gov.ua/laws/show/1264-12/page

⁴ Forest Code of Ukraine (Law № 3852-XII of 21.01.1994, amended) http://zakon2.rada.gov.ua/laws/show/3852-12

⁵ Land Code of Ukraine (Law № 2768-III of 25.10.2001, amended) http://zakon2.rada.gov.ua/laws/show/2768-14

⁶ Draft Law of Ukraine «On amending some laws of Ukraine as for determining the target use of land plots under shelterbelt forests» http://w1.c1.rada.gov.ua/pls/zweb2/webproc4_1?pf3511=58501

Current state of the shelterbelt forests in Ukraine. Existing problems and possible ways to tackle them

Shelterbelt forests (SBF) are artificial plantations that delimit fields and contribute to climate regulation, soil protection and water protection (**Table 1**). Once, they were created in Ukraine as an element of agro-technical measures provide industrial production of agricultural crops⁷. Now these plantations have different wood species, age and structure. Main wood species are red oak (>41%), American ash (15%), bastard acacia (14%)⁸.

Growing shelter-belts for fields is a part of protection forestation that is the basis of *agricultural* afforestation. Taking into account current global warming, specialists of agricultural afforestation consider afforestation as a possible way to mitigate greenhouse effect and negative influence of hot winds⁹.

Table 1. Ecology efficiency of forest shelter-belts¹⁰

Main indexes	Open area	Agro-forest landscape
Water reserve in snow, mm	70-80	110-120
Absorption of water into soil, mm	58-63	100-108
Surface flow, mm	19-20	6-7
Soil washout, m ³ /ha	3.0-4.0	0.5-0.7
Summary evaporation of moisture during vegetation period, mm	750-760	625-640
Relative air humidity at 13-00 in July, %	25-28	30-34
Relative air humidity in dry years, %	14-15	20-22
General number of animal species	35-60	83-149
Zoological mass per 100 ha, kg	180-186	356-880

Without forest belts, air mass may move intensively in winter and spring-winter period that is the main cause of soil erosion (weathering and uneven distribution of fertile layer). In addition, winter

⁷ Analytical report on the legal status of shelterbelt forests http://www.auu.org.ua/pres-sluzba/novini-1/novini-asu/analiticnijcentrasuanaliticnanotatkasodopravovogostatusupolezahisnihlisosmug

⁸ Lesnik V.V., Shum I.V. Shelterbelt forests: agrosilvicultural resources, current state, ways for improvement. Presentation by scientists of the Institute of agro-ecology and nature management (Kyiv).

⁹ S.V. Rogovskyi, I.D. Vasilenko, V.M. Cherniak, V.M. Khryk. Agricultural afforestation: practical work. Textbook. Kyiv, 2011.

http://elibrary.nubip.edu.ua/11414/1/%D0%90%D0%B3%D1%80%D0%BE%D0%BB%D1%96%D1%81%D0%BE%D0%BC%D0%B5%D0%BB%D1%96%D0%BE%D1%80%D0%B0%D1%86%D1%96%D1%8F-%D0%BF%D1%80%D0%BA%D1%82%D0%B8%D0%BA%D1%83%D0%BC.pdf

¹⁰ Source: materials of Ukrainian company AltBioT Ltd that specializes in reconstructing and planting forest shelterbelts.

crops are severely damaged due to uneven distribution of snow layer and freezing-out central parts of a field in winter.

In Ukraine, average yearly loss of agricultural product due to the combined influence of natural and anthropogenic factors is about **10-12** Mt of grain equivalent^{11, 12} (**Fig. 2**). At that, specialists point to the following lines of *the positive influence* of SBF upon agriculture^{11, 13, 14}:

- yield of crops increases by 15-20% as compared with unprotected fields;
- agro-chemical properties of soil improve;
- negative influence of wind and water erosion upon the fertile layer is weaker: wind velocity decrease by 20-30% at the fields protected by forest belts;
- microclimate conditions improve: on the lands protected by forest shelter-belts, 80% of moisture penetrate into soil; nonproductive evaporation of moisture decreases by 2 times; temperature of the air surface layer increases by 1-3 °C, and relative humidity grows by 3-5%;
- agricultural land are better protected from motor transport emissions;
- favorable conditions are created for ecological and stable crop farming, for ecological and efficient land use.

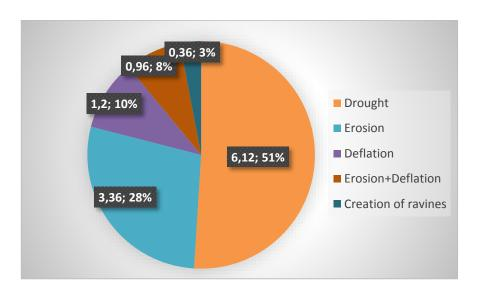


Fig. 2. Assessment of impact of different factors upon the loss of agricultural product (calculation for $12 \, Mt$ of grain equivalent)^{10, 15}

 $^{^{11}\ \}underline{http://latifundist.com/blog/read/1294-10-insajtov-dlya-agrariev-ot-profilnyh-i-neprofilnyh-spetsialistov}$

¹² Godovaniuk A.Y. Shelterbelt forests have required protection themselves for over twenty years. Legal aspects of the problem // Topical policy problems, 2013, issue 49, p. 228-237.

¹³ Openko I.A., Yevsiukov T.O. Land under protection forest plantations for fields: present state, problems, ways for solution // Balanced nature management, № 1, 2014, p.125-131. http://natureus.org.ua/repec/archive/1 2014/22.pdf

¹⁴ Lukisha V.V. Ecology roles of protection forest plantations for fields // Ecology sciences, 2013, № 2, p.56-64. http://ecoj.dea.gov.ua/wp-content/uploads/2013/02/shelter.pdf

¹⁵ Eolian erosion, also called deflation, is the removal of loose, fine-grained particles by the turbulent action of the wind https://en.wikipedia.org/wiki/Aeolian_processes#Eolian_erosion

Average percentage of protection forests in Ukraine is **1.3-1.5%** while the optimal one should be **3-4.5%** depending on a natural-climatic zone^{14, 16, 17}. Thus, to ensure reliable protection of fields, the area of forest shelter-belts must be increased by 2-3 times.

The State program for the formation of the national ecology network of Ukraine for 2000-2015¹⁸ envisaged creation (planting) of 174,000 ha of shelterbelt forests. Activity to increase the area of SBF was also planned by the State target program «Forests of Ukraine» for 2010-2015¹⁹ In reality, the area of SBF does not increase and, moreover, decreases almost every year (**Table 2**) that gives concern to specialists. During past 10 years, there have been planted the same amount of SBF as during one year in 1980s. The dramatic decrease in the forest planting areas directly affected the amount of SBF put into use – their amount was reduced by 90% as compared with 1990²⁰.

Table 2. Area of the shelterbelt forests in Ukraine²¹

	Area, 1000 ha			
Data as of:	Shelterbelt forests Other protection forest plantati			
01.01.2011	449.0	989.5		
01.01.2012	446.5	1000.2		
01.01.2013	446.6	1035.6		
01.01.2014	446.1	1032.9		
01.01.2015	446.1	1034.8		

According to official statistical data, at present there are **446,000** ha of the shelterbelt forests in Ukraine. The biggest areas are located in Zaporizhzhia oblast (51,900 ha), Odesa oblast (50,000 ha) and Dnipropetrovsk oblast (42,500 ha), while Ivano-Frankivsk, Rivne and Chernivtsi oblasts do not have SBF at all (**Table 3**).

A number of specialists consider the official statistic data unreliable taking into account that the shelterbelt forests undergo illegal felling, and state inventory of SBF has not been conducted since

http://zakon3.rada.gov.ua/laws/show/1989-14

http://zakon5.rada.gov.ua/laws/show/977-2009-%D0%BF/page

¹⁶ Pylypenko O.I., Justification of parameters of the protection forest percentage / O.I. Pylypenko,

V.Yu. Yukhnovsky // Scientific bulletin of NAU. – K.: NAU, 1998. – Issue 10. – p. 326-342.

¹⁷ Stadnyk A.P. Problems of the protection afforestation and agricultural afforestation in Ukraine and ways to solve them // Agrobiology. – 2012. - № 8. – p.153-157. <a href="http://www.irbis-nbuv.gov.ua/cgi-bin/irbis_nbuv/cgiirbis_64.exe?121DBN=LINK&P21DBN=UJRN&Z21ID=&S21REF=10&S21CNR=20&S21STN=1&S21FMT=ASP_meta&C21COM=S&2_S21P03=FILA=&2_S21STR=agr_2012_8_40

¹⁸ Approved by the Law of Ukraine \mathbb{N} 1989-III of 21.09.2000 (amended)

¹⁹ Resolution of CMU № 977 of 16.09.2009 (amended)

²⁰ I. Lytsur. How to prevent disappearance of shelterbelt forests after the end of land reform? http://ua-ekonomist.com/11548-yak-ne-dopustiti-zniknennya-polezahisnih-lsovih-smug-z-zaknchennyam-zemelnovi-reformi.html

²¹ Data obtained from the State Statistics Service of Ukraine by request. Letter № 15.2-20/112 of 29.01.2016.

1976^{22, 23}. Actual area of SBF is assessed by the specialists at **350,000** ha, and to achieve normative indexes it is necessary to plant **700,000** ha more.

Table 3. Area of protection forest plantations in Ukraine as of 01.01.2015²¹

01-14-	Area, 1000 ha		
Oblasts	Shelterbelt forests	Other protection forest plantation	
Ukraine	446.1	1034.8	
AR Crimea	23.9	8.6	
Vinnytsia	17.6	16.0	
Volyn	0.2	18.4	
Dnipropetrovsk	42.5	44.1	
Donetsk	31.9	21.1	
Zhytomyr	5.0	43.1	
Zakarpatska	0.1	30.9	
Zaporizhzhia	51.9	58.2	
Ivano-Frankivsk	-	18.9	
Kyiv	12.3	53.4	
Kirovograd	28.1	17.3	
Lugansk	30.3	115.6	
Lviv	0.1	36.8	
Mykolaiv	33.8	18.9	
Odesa	50.0	30.3	
Poltava	20.0	53.5	
Rivne	-	63.6	
Sumy	13.0	58.9	
Ternopil	0.9	61.1	
Kharkiv	26.5	123.0	
Kherson	29.0	56.6	
Khmelnytsky	4.2	45.4	
Cherkasy	14.1	14.6	
Chernivtsi	-	2.3	
Chernihiv	10.3	22.9	
Kyiv city	-	0.2	
Sevastopol city	0.4	1.1	

Shelterbelt forests protect millions hectares of cropland in Ukraine (*1 ha of the forest belt protect 20-30 ha of arable land*). That contributes to more effective use of the land and reduced prime cost of crop growing products²⁰. It is obvious that the shelterbelt forests play an important role for the national economy.

²² V. Nazarenko. Why no one need shelterbelt forests?

http://www.gorod.cn.ua/news/gorod-i-region/37379-chomu-polezahisni-lisosmugi-nikomu-ne-potribni.html

²³ V.Yu. Yukhnovsky, V.M. Maliuga, M.O. Shtofel, C.M. Dudarets. Ways to solve the problem of agricultural afforestation http://nubip.edu.ua/sites/default/files/u39/CNFNNZ.pdf

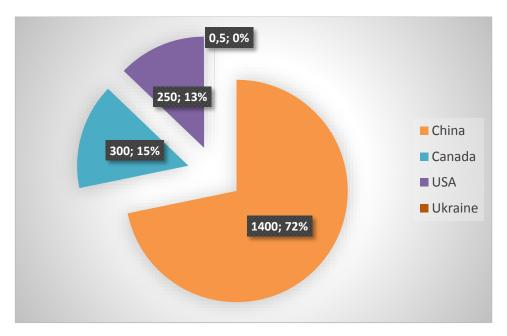


Fig. 3. Structure of the creation of protection forest plantations in the world, 1000 ha, 2012¹⁰

Unfortunately, the shelterbelt forests are now neglected in the country. As a result, they *cannot* play their protection role. In addition, due to the improper state of SBF, up to 3 m of the field bordering the forest plantations come out of agricultural management. After the reconstruction (cleaning cutting) of SBF these parts of the field can be used again. According to data of the Institute of agro-ecology and nature management (Kyiv), as of beginning of 2011 only 5% of the total area of SBF went through the forest amelioration care⁸.

In fact, now the forest shelter-belts belong to nobody as *their owners are unknown*. As a result of the implemented land reform, land shares became private ownership of the farmers, while SBF located on the shares remained in the state ownership. Due to the undivided object of ownership and uncertainty of the state ownership (SBF remained no one's property), the private ownership almost completely "took up" the state ownership. Legal collision also lies in the fact that potentially, shelterbelt forests are the lands for agricultural use but are not agricultural land^{20, 22}.

Main part of the shelterbelt forests was created in 1950-70s. They belonged to collective farms and obtained depreciation deductions. The funds were used for the salary of agrosilviculture specialists. Now a private owner is not interested in caring of SBF or paying someone for this. That is why the amount of the shelterbelt forests decreases considerably. And it is connected not only with illegal felling but also with less amount of forest plantations created and put into use. To stabilize the amount of SBF and prevent their decrease and disappearance, it is necessary to put into use about 4,000 ha each year. That requires planting 6,000-7,000 ha of SBF per year. A similar result can be obtained from another calculation, namely, to divide the area of SBF by their lifetime of 60-70 years²⁰.

Shelterbelt forests, which are not passed into ownership and are not put into permanent use (about 318,000 ha²³), are not subject of protection, care and recovery (**Fig. 4**). Absence of improvement felling led to getting up roots and young growth; the number of rodents increased sharply. Illegal felling results in soil sodding and packing, appearance of young growth and shrubs. Very often, forest plantations become the source of weeds, are used as pasture and landfill, and are damaged by fire during burning stubble remains on the fields.



Fig. 4. Current state of shelterbelt forests in Ukraine as a result of absence of care of them

Furthermore, forest plantations without proper care *lose* their wind breaking and water regulation properties due to the damage of their *construction*²⁴. Air flows do not pass through them, and round the tree and shrub plantations, and the wind blows out the fertile soil from some areas of the field and carries it in excessive quantities on the border of shelterbelts. In addition, some parts of the field have excessive moisture, while the others lack for it¹¹.

Thus, the current problems related to the proper management, control and protection of land under SBF that urgently require settlement are¹³:

• identification of the owner of land under SBF and their legal regime;

²⁴ Information on shelter forest constructions and wind breaking action is presented in **Annex 1**.

- inventory and registration of land under SBF (quantitative and qualitative) and also their state and land-improvement efficiency;
- improvement of economic condition of SBF and land under them.

Legal basis for the creation of linear shelterbelt forests (including SBF) and shelter forest management is *Conception for the development of agricultural afforestation* $(2013)^{25}$. Implementation of the Conception is planned during 2014-2025 according to the following approved *Action Plan*²⁶:

- 1. To suggest amendments to existing laws and other legal documents regarding reforestation, the use and management of linear shelter forests (hereafter shelter forests) (2015-2016).
- 2. To develop a state support system for the creation of shelter forests (2016-2017).
- 3. To carry out inventory of lands under shelter forests (2015-2017).
- 4. To provide management of the shelter forests (2017-2020).
- 5. To introduce monitoring of the shelter forests as a part of forest monitoring (2016-2025).
- 6. To determine norms for the creation of shelter forests taking into account types of soil and natural zones (2015-2018).
- 7. To develop a qualification description for the position of agrosilviculture specialist (2014-2015).

It should be noted that the above actions are quite well in line with recommendations of Ukrainian specialists as for solving problems of SBF^{13, 23}. One of alternative opinions is that inventory of shelterbelt forests at the expense of state budget is not feasible. That is why it is suggested to determine and register the area of existing SBF in the course of their reconstruction (cleaning cutting) and renewal (planting). Specialists also think that SBF must be protected from illegal felling to the extent of criminalizing it.

Recommendations for the renewal and reconstruction of shelterbelt forests in Ukraine

We consider it necessary to perform deep reconstruction and renewal of the shelterbelt forests. The activity must be carried out according to science-based recommendations within a target *State Program* that should be elaborated based on the *Conception for the development of agricultural afforestation*^{25, 26}. The activity should be supervised by the Research Institute of Forestry and Agricultural Afforestation (Kharkiv city)²⁷ that is the leading Ukrainian scientific institution in this area.

Implementation of the suggested State program will result in the *recovery* of protection properties of forest plantations and creation of the additional *resource of wood fuel*. At that, priority should

2

²⁵ Resolution by CMU № 725-p of 18.09.2013 http://zakon5.rada.gov.ua/laws/show/725-2013-%D1%80

²⁶ Resolution of CMU № 582-p of 18.06.2014 http://zakon3.rada.gov.ua/laws/show/582-2014-%D1%80

²⁷ http://uriffm.org.ua/

be given to *southern-eastern* oblasts of the country as they are agrarian regions with lack natural forest. For these regions, we suggest to plant walnut in the *end rows* of SBF (both, reconstructed and renewed) so that people will be able to collect walnuts and sell to procurement companies. This will allow to launch an additional economic activity.

Thus, the reconstruction of shelterbelt forests in Ukraine will give an opportunity to restore ecosystem balance and increase the yield of agricultural crops by **0.3-0.6** t/ha¹¹. Additional outcome of the state program implementation will be development of local economies and creation of new jobs in rural areas, in amount of about **10,000**.

We suggest the following *basic conception* for the practical implementation of reconstruction and renewal of shelterbelt forests in Ukraine:

- To have right to perform reconstruction and planting of SBF, a specialized company must go through a *tender*. Such companies should possess their *own* (not leased) machinery for felling trees, processing tops and roots and producing wood chips.
- The right to hold tenders should be given to local authorities *at least at the level* of regional state administration. That will allow to avoid possible disputes between districts of an oblasts where the activity on SBF is planned.
- *Private* companies ought to have right to take part in the tender as it is stated in the *Conception for the development of agricultural afforestation*²⁵ that activity on the optimization of area of linear shelter belts may be financed by investors.
- The company that wins the tender should have *right* for a long-term (20-25 years) leasing or concession of the shelter forests to perform the planned activity. Legal basis for this must be *included* in the current legislation of Ukraine.
- Reconstruction and planting of SBF is carried out mainly at the expense of *investors*.
- Wood obtained in the course of reconstruction and renewal of shelterbelt forests (a) is the *property* of the investor and "*payment*" for his work; (b) *obligatory* must be used for energy (*except for* trees that can be used as merchantable wood).

Wood of SBF in Ukraine is mainly of *low quality* (**Fig. 5**). That is why almost all the residues of the cleaning cutting can be sustainably used for energy. According to expert estimation, in the course of SBF reconstruction one can obtain **100-200** solid m³ of low-quality wood per hectare ¹⁰. For the country as a whole it is:

$$175 \text{ s.m}^3/\text{ha} \times 446,000 \text{ ha} = 78 \text{ mln.s.m}^3, \text{ or } 54.6 \text{ mln.t}$$

Taking into account that implementation of the State Program will take 15-25 years, annual amount of wood residues available for energy is:

²⁸ Based on 700 kg/m³ wood density and its heating value of 10 MJ/kg.







Fig. 5. Examples of low-quality wood from Ukraine's SBF¹⁰

Ideas for the implementation of a pilot project in Mykolaiv oblast

This section presents general description of a *potential pilot project* on the reconstruction and renewal of SBF in Mykolaiv oblast as an example for the replication in other Ukraine's regions. The information is based on a techno-economic assessment developed by a specialized Ukrainian company that has successful experience in this area¹⁰. It is also envisaged that another specialized organization, the Research Institute of Forestry and Agricultural Afforestation (Kharkiv city)²⁷, will participate in the project.

About 12,000 ha of SBF in Mykolaiv oblast are planned to be involved in the project (the total area of SBF in the oblast is over 30,000 ha). It is supposed that annually 450 ha will be reconstructed and renewed (**Fig. 6**).

The project includes the following *stages*:

- Development of legal normative documents that are legal basis for the reconstruction and renewal of shelterbelt forests in Mykolaiv oblast.
- Development of construction documents, assessment of the project cost.
- Execution of reconstruction and renewal of shelterbelt forests.
- Collection of wood residues and production of wood chips.
- Sale of the wood chips to consumers.

It is planned that the work will be done by special certified multiple-skill teams (**Fig. 7, 8**). The project profit is based on selling wood chips to consumers. Payback period of the project is 2-3 years.

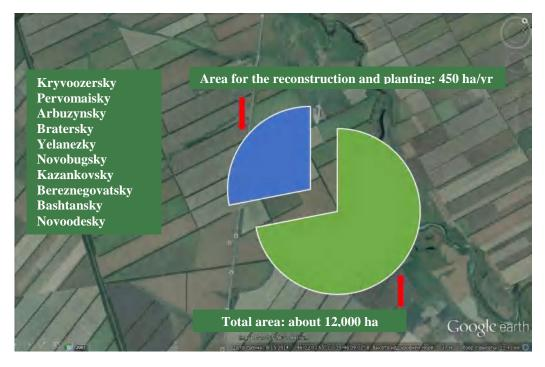


Fig. 6. Districts of Mykolaiv oblast involved in the planned pilot project on the reconstruction and renewal of SBF¹⁰



Puc. 7. Certified working teams at work



Puc. 8. Machinery used by the working teams

Forest plantations alongside of motor roads and railways

On motor roads, the main source of air pollutants is vehicles. To reduce the level of air contamination, among other technical and sanitary measures, they apply *afforestation alongside of motor roads* (**Fig. 9**). In addition, the vehicles are also the source of other negative impacts, such as noise and vibration. Forest plantations play an important part in reducing their levels to the established standards (**Table 4**).



Fig. 9. Forest plantations along motor roads

According to State Standard of Ukraine # 3587²⁹, shelter forests outside settlements should be located at the distance of at least 8.25-14 from the road edge depending on a road type (**Table 5**). The document also prohibits planting trees and bushes on road borders and shoulders of road. Such plants must be removed during 10 days from the moment of their discovery.

Table 4. Reduction of noise level by shelter forests, dB³⁰.

	Plantation	Reduction of noise level behind the plantation strip, dB			
Type of plantation	width, m	Traffic intensity, cars/hour			
		<60	200	600	>1200
1. One row with chess trees planting in a strip	10	4	5	5	6
2. Two rows with the distance between rows of 3-5 m; rows are similar to the one raw planting	10	8	9	9	10
3. Three rows of hardwood species with shrubs in the form of hedges	10	6	7	8	8
4. Four rows of hardwood species with shrubs in the form two-level fence	15	7	8	9	9
5. Four rows of coniferous species with chess planting and two-level shrub	15	13	15	17	18
6. Five rows of hardwood species (similar to item 4)	20	8	9	10	11
7. Five rows of coniferous species (similar to item 5)	20	14	16	18	19
6. Six rows of hardwood species (similar to item 4)	25	9	10	11	12

Table 5. Requirements on the green spaces allocation on public roads²⁹.

Road category	The distance from the roadway edge to the nearest edge of the tree trunk (edge of the shrub), not less than, m
I	14.00
II	11.25
III	9.50
IV	9.00
V	8.25

An organization responsible for the management of road within a settlement should also supervise observance of the norms as for location of green plantations along the road (**Table 6**). The distance

²⁹ State Standard of Ukraine (ДСТУ) # 3587. Motor roads, streets and railway crossings. Requirements to operation state // State Standard of Ukraine, 1997. http://ukryama.com/files/DSTU3587-97UA.pdf

³⁰ Environmental requirements for roads. Designing // Sectorial building standards ΓБH B.2.3-218-007:2012. State Agency of automobile roads of Ukraine (Ukravtodor) http://www.ukravtodor.gov.ua/uploads/files/201401/2014-01-09-01-02-05-v-2-3-218-007-2012.pdf

between the road edge and crown must be at least 0.5 m. If the norm is not observed, cutting (felling) of the green plantation should be performed during a month from the moment of discovery of the violation.

Table 6. Requirements on the distance between green spaces and roads in the inhabited locality²⁹.

Distance from the edge of the street roadway to the nearest edge of:		
a tree trunk: not less than 4 m a shrub: not less than 1.5 m		

Note. The shrubs height in case of their placement at a distance from 1.5 m to 5 m from the roadway edge should not exceed 0.5 m

It should be noted that together with the positive role (reduction of air pollution and noise level) forest plantations along motor roads play a *negative role*. If in an emergency vehicle is heading off to the roadside, the probability of fatal outcome is much higher in case of a collision with a tree trunk than with the bushes. In the world practice it is more often to consider *gradually changing of forest plantations along the motor roads with a shrub plantations*. Woody biomass obtained in the course of this activity can be used for *energy purposes*.

There is an absence of statistical data on the area of shelter forest along roads. The collection of this data is not provided by the forms the State Statistics Service of Ukraine. ³¹. So only expert evaluation can be done based on length of public roads of national importance (49117.4 km³²) and the possible width of forest belts (10 m, see. **Tab. 4**). Accepting that the reconstruction will be carried out on quarter of the road length during 10 years, the total amount of wood fuel will be:

in total: $49117.4 \text{ km} \times 10 \text{ m} \times 0.25 \times 175 \text{ s.m}^3/\text{ha} = \textbf{2.15} \text{ mln. s.m}^3$, or about **1.5** mln. t. per year: $2.15 \text{ mln. s.m}^3/10 \text{ years} = \textbf{215} \text{ th. s.m}^3/\text{year, or } \textbf{150} \text{ kt/year } (\textbf{51.4} \text{ ktce/year})^{28}$.

According to the State Building Standards³³, *shelter forest along the railways* (**Fig. 10**) is used to protect them from snow, sand and earth drifts and the harmful effects of adverse natural phenomena. They are also used to protect against noise during trains passing and against dust during mass transportation of bulk cargo. It should be noted that when the technical measures for the protection of the railway are chosen, preference is given to the creation of shelter forest.

Special windproof forests³⁴ are designed for railways sections undergoing the annual impact of strong winds (with a speed of 15 m/s and above), in places of ice formation and drift of track by a fine soil on non-agricultural land or lands unsuitable for growing crops. The arrangement of windproof forests are permitted on agricultural land with the consent of their owners when gusts

³¹ Letter from the State Service of Ukraine for surveying, mapping and cadaster № Γ-857/0-593/6-16 of 10.03.2016.

³² Resolution by CMU № 712 of 16.09.2015 «On approval of the list of public roads of national importance» http://zakon0.rada.gov.ua/laws/show/712-2015-%D0%BF/page

³³ State Building Standards B.2.3-19-2008. Transport facilities. Railway track 1520 mm. Design standards. // Ministry of Regional Development of Ukraine, Kyiv, 2008. http://dbn.at.ua/load/normativy/dbn/1-1-0-126

³⁴ Wind decreasing forests are the forests in areas of railways, preventing the annual action of strong winds (with a speed of 15 m/s and above).

of strong wind could endanger the safety of trains. In blizzard areas the width of windproof forests, the design of forest belts and the composition of plantations are developed in general per sample of snow proof forests. It is allowed to take the width of these belts at the level of 12-15 m in areas where the snowstorm is not observed.

The distance from the axis of the last track, located on the embankment and zero locations³⁵, to forest is taken 30 m in perpendicular directions of blizzard winds and 20 meters in oblique directions.

In the steppe and forest-steppe zones, on areas that covered with snow, shelter forest is created at the distance of at least 20 m from the axis of the last track, but no closer than 5 m from the excavation edge at the point its biggest depth.



Fig. 10. Shelter forest along the railways.

The width of the belts is determined in the process of railway design or implementation of measures to enhance the protection of existing railways and is agreed with the railway service. Shelter forest can have one or many belts, their characteristics and placement depend on soil and climatic conditions and the amount of snow that is fallen during the winter. Approximate characteristics of shelter forest are presented at the **Table 7**.

Oak, pine, larch, ash, spruce, black walnut, Ailant, white acacia, poplar, alder and others can be used as basic species for railways shelter forest in Ukraine. Railway divisions of shelter forest (separated structural divisions of the railway) are created for the care and maintenance of shelter forest.

³⁵ Zero location is the section of railway track, where the bottom of track's top is arranged in the marks of natural earth surface (including transition of excavation in the mound).

Table 7. Approximate characteristics of shelter forest along railway track ³³.

Structure of the	Snow gathering,	Width of belts, M	The width of the gaps
plantation	m ³ /linear meter of width	width of beits, m	between the belts, m
One-belt	Up to 100	15-35(50)*	-
2-3-belts	101-300	35-65	10-20
3-belts	More than 301	15-35	35-40

^{*} the maximum width of belt for one-belt plantations.

If the railway track crosses forests, then the adjacent woods belong to a *special protection zone* with width not less than 500 meters from each side. Continuous felling of trees is prohibited in this zone.

We believe that the width of shelter forest along railways is overly broad in many cases. It seems appropriate *to reduce* them to a (maximum) 10 rows of trees. Biomass obtained in the course of this activity could be used for the *production of biofuels*.

Since there is an *absence*³¹ of statistical data on the area of shelter forest along railways, only expert evaluation can be done based on length of public railway tracks (20948.1 km³⁶), the possible width of forest belts (15 m, see Table 7) and the same assumptions as for shelter forest along motor roads. Then the amount of wood fuel derived from the reconstruction of shelter forests along the Ukrainian railroad will be:

in total: 20948.1 km × 15 m × 0.25×175 s.m³/ha = **1.37** mln. s.m³, or about **0.96** mln. t. per year: 1,37 mln. s.m³/10 years = **137** th. s.m³/year, or **95.9** kt/year (**32.7** ktce/year)²⁸.

Dead-wood

Dead-wood is standing dead trees and bushes. The cause of the formation of dead-wood is sharp climatic fluctuations of temperature and moisture, "lower fire" (burning of dry grass during which trees are not burnt, but much damaged), thermal, chemical, mechanical, or other significant damage of the root system, bark or foliage of trees, as well as their aging and drying³⁷.

Experts do not object that the dead wood from natural forests may be almost completely utilized for energy production. Yet it is necessary to leave in place several large trees per hectare for biodiversity³⁸.

http://www.ukrstat.gov.ua/operativ/operativ2005/tz/tz_rik/tz_u/ts_u.htm

³⁶ Data od State Statistical Service of Ukraine

³⁷ https://uk.wikipedia.org/wiki/%D0%A1%D1%83%D1%85%D0%BE%D1%81%D1%82%D1%96%D0%B9 (Wikipedia).

³⁸ Legislative and regulatory support for Conservation of Nature in the forest sector of Ukraine. Analytical Report, 2012.

http://fleg1.fleg.org.ua/fileadmin/user_upload/ufs/04.%20Program%20Information/4.02%20Program%20Components/4.02.05%20Public%20Awareness/Final_Report_June_29.pdf

Dead-wood exists in all woods and along with other types of waste of growing forest plays an important role in the cycle of the organic substances. Under normal conditions, the amount of dead wood is up to 10-11 m³/ha. A separate dangerous case for the environment is mass drying of trees, when the amount of dead wood per hectare is increased by the order.

In the Ukrainian Carpathians, the area of diseased firs is growing annually. *Fir forests dry* and fall. The first forestry experts drew attention to the phenomenon about 30 years ago, but lately drying firs become widespread³⁹. Forests of Lviv and Ivano-Frankivsk regions have the largest impact. According to the Institute of Ecology of the Carpathians, the main reason for the disease of firs is mottled butt rot and some other factors^{40, 41}. Now, the area of drying firs is estimated at 30-35 th. ha, and the volume of dead wood -7.4 mln. m³ (**Table 8**). If this area was cleared of dead-wood within 5-10 years⁴², then every year we could get about **0.5-1** mln. m³ of wood fuel (**0.2-0.4** Mtce).

Table 8. Estimation of dead-wood stock in the Ukrainian Carpathians and Polissia

Danian	Dead-wood area,	Dead-wood volume,	
Region	th. ha	th. m ³	
Ukrainian Carpathians (drying of firs)			
Ivano-Frankivsk	30-35 ^{43,44}	4000-7000 ^{39, 40}	
Lviv	30-33	4000-7000	
Ukrainian Polissia*			
(dead-wood of soft-leaved forests) ⁴⁵			
Volyn	5.3	50.1	
Zhytomyr	14.5	165.2	
Kyiv	3.7	52.7	
Rivne	6.8	78.7	
Sumy	6.1	60.0	
Chernihiv	4.0	38.8	
Total, Ukrainian Polissia	40.4	445.5	

^{*}only oblasts which belong to Ukrainian Polissia region were taken into account

http://vidido.ua/index.php/pogliad/article/ploa hvorih smerek u karpatah zbil shilasja - ekologi/

http://www.lvivlis.com.ua/uk/Media about us/337.html

³⁹ Bohdan Skavron. Why the Carpathians are turning reddish? http://gk-press.if.ua/x4665/

⁴⁰ Bohdan Kushnir. Mass drying of firs in the Carpathians. http://www.lvivlis.com.ua/uk/Media about us/337.html

⁴¹ The area of diseased firs in the Carpathians has increased.

⁴² Academician Myhailo Holubets, honorary director of the Institute of Ecology of the Carpathians, estimates deadwood fir trees in the Carpathians in 4-5 Mm³, and believes that the area must be cleared of fallen trees within 5 years.

⁴³ Nadiia Sapyga. Environmental disaster: In the Carpathians fir trees dry by hectares. http://zik.ua/news/2015/07/16/ekologichna_katastrofa_u_karpatah_smereky_vsyhayut_gektaramy_607957

⁴⁴ Svitlana Isachenko. The Carpathians lost firs. http://www.fleg.org.ua/konkurs-2014/292

⁴⁵ A. Bilous. The stock of dead-wood and debris-strewn soft-leaved forests of Ukrainian Polissia // Scientific reports of NULES, No. 4, 2013.

In soft-leaved forests of Ukrainian Polissia, the total volume of dead wood is estimated at more than 445 th. m³ over the area of 40 th. ha⁴⁵, including about 165 th. m³ in the Zhytomyr oblast (14.5 th. ha, and this area has increased over the past 2 years for more than 2 th. ha because of drying pines⁴⁶) (see **Table 8**). More than half of the dead-wood amount of the Ukrainian Polissia is concentrated in birch forests (54%), alder forests (31%), aspen forests (9.3%) and other types of plantations (5.7%). The average amount of dead-wood is 11 m³/ha.



Fig. 11. Pines drying in forests of Zhytomyr oblast.

Experts believe that in Ukraine the system of forest accounting does not provide reliable information on volumes of dead wood and its development in forests of the country. When forest management, the volumes of dead-wood and fallen trees are evaluated by eye, but only in taxation forest plots⁴⁷ with the presence of these categories of wood above a certain limit (usually 5 or 10 m³/ha) ⁴⁸. Using a specific methodological approach, experts from NULES have estimated the amount of dead-wood in Ukraine at 92.6 mln. m³ (with a mean square error of 10-15%) (**Table 9**).

Assuming that only *a half* of the total volume of dead-wood is technically achievable and economically viable for utilization over 10 years, this amount will be:

92.56 / 2 / 10 = 4.63 mln. m³/yr or 3.24 mln. t/yr (1.44 mln. tce/yr)⁴⁹.

⁴⁶ Pines dry in Zhytomyr forests because of the global warming. http://zhzh.info/news/2015-09-10-25010

⁴⁷ Forest plot is one of types of forest areas.

⁴⁸ Carbon, climate and land management in Ukraine: the forest sector: Monograph / [A. Shvydenko, P. Lakyda, D. Shchepashchenko, R. Vasylyshyn, Yu. Marchuk]. – Korsun-Shevchenkivskyi: Individual entrepreneur V. Gavryshenko, 2014. – 283 p.

⁴⁹ Based on 700 kg/m³ wood density and its calorific value of 13 MJ/kg.

Table 9. Amount of standing dead-wood and fallen dead-wood in forests of Ukraine⁴⁸.

	The area of forest		Volume, mln. m ³	
Region	divisions covered with	Volume of wood,	standing	fallen
Region	forest vegetation, th. ha	mln. m ³	dead-wood	dead-
				wood
AR Crimea	311.5	44.59	1.99	1.61
Vinnytsia	346.5	71.80	3.16	2.55
Volyn	624.6	127.64	5.23	4.22
Dnipropetrovsk	179.2	19.78	1.19	0.46
Donetsk	184.1	25.52	1.42	0.55
Zhytomyr	1001.6	220.99	9.30	7.51
Zakarpatska	656.7	211.31	7.91	8.57
Zaporizhzhia	101.0	6.38	0.61	0.24
Ivano-Frankivsk	571.0	156.26	6.29	6.81
Kyiv	655.4 164.32		9.65	7.79
Kirovograd	164.5	24.78	1.29	0.50
Lugansk	292.4	44.63	2.25	0.88
Lviv	621.2	158.57	6.65	7.20
Mykolaiv	98.2	7.37	0.59	0.23
Odesa	203.9	18.54	1.79	0.70
Poltava	247.4	53.69	2.25	1.63
Rivne	729.3	137.47	6.04	4.37
Sumy	425.0	109.25	4.76	3.45
Ternopil	183.2	36.29	1.46	1.06
Kharkiv	378.3	81.12	3.71	2.69
Kherson	116.3	11.55	0.83	0.32
Khmelnytsky	265.1	57.03	2.40	1.74
Cherkasy	315.1	72.24	2.76	2.00
Chernivtsi	236.7	65.49	2.39	2.59
Chernihiv	665.7	175.36	6.66	4.82
Total	9573.9	2101.97	92.56	74.49

Conclusions

Wood biomass traditionally has been widely used in Ukraine for energy production. Demand for wood fuel is growing, while the potential of wood biomass is rather limited. To increase the energy potential of wood biomass along with the traditional sources (felling residues, wood processing waste, and fuelwood) additional sources should be obtained. They can be shelterbelt forests, shelter forests along motor roads and railways, and also dead wood.

Shelterbelt forests are artificial plantations that delimit fields and contribute to climate regulation, soil protection and water protection. Due to the uncertain legal situation that has created in Ukraine with the owner of SBF, the shelterbelt forests for many years have not received proper care and

gradually have lost their protective properties. Shelterbelt forests need urgent reconstruction and renewal. Through the implementation of these works, it is real to obtain additionally about 1 mln. t/yr of wood fuel.

Caring of forest belts along motor roads and railways can provide another **84** ktce/yr of biomass. Dead wood is also a powerful potential source of wood for energy production in the amount of more than **1.4** mln. tce/yr.

Thus, the total amount of wood fuel from additional sources in Ukraine is estimated at **2.5** mln. tce/yr (**Table 10**). This amount is very significant, because it increases the existing energy potential of wood (2 mln. tce/yr from conventional sources) in **2.3** times up to **4.5** mln. tce/yr (**Fig. 12**).

Table 10. Estimation of fuel wood resources from additional sources in Ukraine.

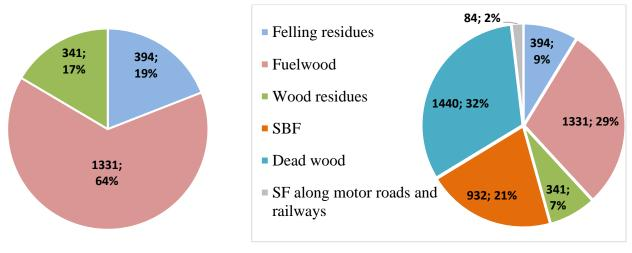
Source of wood fuel	Total, mln. t*	Number of years of use **	Annual potential of wood fuel (technically achievable, economically feasible)	
			kt/yr	ktce/yr
SBF	54.6	20	2730	932
SF along motor roads	1.5	10	150	51.4
SF along railways	0.96	10	96	32.7
Dead wood	32.4	10	3240	1440
Total	89.46		6216	2456

^{*} For the evaluation of the technical/economic potential of wood fuel

Participation of **private companies**, which will be able to **raise funding and provide appropriate material resources**, is vital for the implementation of projects for the reconstruction and renewal of SBF, obtaining of wood fuel by ordering other protection plantation, and harvesting of dead wood. To do this, *some amendments and additions* should be introduced in the current legislation of Ukraine. These changes should *resolve a number of important questions*, including:

- identifying of an owner of shelterbelt forests;
- granting the right to hold a tender for reconstruction and renewal of SBF to local authorities at the level not lower than the oblast state administrations;
- providing the possibility of long-term lease of SBF and other protective plantations for private companies;
- providing the possibility for private business to have an access to dead wood and logging waste.

^{**} As a guide.



Wood biomass from traditional sources: total **2067** ktce/yr

Wood biomass from traditional and additional sources: total **4523** ktce/yr

Fig. 12. Energy potential of wood biomass in Ukraine (2014).

Annex 1. Constructions of shelter forests

Construction is a geometrical arrangement of trees and shrubs in the area, which provides in longitudinal and vertical section of a shelter forest the presence of gaps, changes the aerodynamic properties of the surface wind flow throughout the entire life cycle and determines the ameliorative effect on the surrounding areas. Dimensions of clear spaces and their area determine wind penetration (openness) of linear plantations. There are thickly planted (windproof), open planted and thinly planted constructions⁹.

Thickly planted (windproof) shelter forest is complex mixed plantings with shrubs (bushes), in which the last mentioned make up about a third. They are characterized by the presence of small gaps in the longitudinal profile of a shelter forest. Most of the air flows flow over such shelter forests, and about 10% of the wind passes through them.

Open planted shelter forest is characterized by more equal distribution of gaps in the longitudinal profile of a shelter forest (15-35%), and its wind penetration reaches 50-75%. The main amount of the air flows passes through the gaps, the rest flow over the shelter forest. Openness of the shelter forest depends on the wood species (here high bushes is 10-20%) and the width. Its density can be adjusted by cleaning cuttings.

Thinly planted shelter forests are characterized by more equal distribution of gaps between tree stems, tree crowns and near the ground area of the longitudinal profile of the shelter forest. There are no bushes, but there are low-growing shrubs (up to 1 m) in such shelter forest. Sometimes there are tall bushes in the lower storey, but they periodically (3-5 years) are polled, that is cut down. There are very few gaps in the crowns, but they amount to 30-70% in the middle and lower parts of the longitudinal profile of the shelter forest. Wind penetration of such shelter forest is 70-75%.

The effectiveness of wind-regulating shelter forests is determined by their influence on the surrounding area and the degree of reduction of the wind speed. The greater the height of the shelter forest, the larger area it protects. **The distance of the protective effect** of shelter forests (wind shade) is determined by the distance multiplied on the average height of trees in the shelter forest. It is higher in thinly planted shelter forests than in thickly planted ones.

The distance of wind braking effect of shelter forests is expressed by the distance multiplied on their height. Maximum impact of the thickly planted shelter forest on reducing of wind speed at ground level is 40H (height), open planted -60 H, thinly planted -80 H. However, the most effective affected area (average) of thickly planted construction is 15H, open planted -20 H, thinly planted -20-30 H. This figure depends on wind penetration of the shelter forests and wind speed.

By types of construction, SBF in Ukraine are divided into thinly planted (16.8%), open planted (31.6%), and thickly planted $(16.8\%)^8$.

Abbreviations

CMU - Cabinet of Ministers of Ukraine

ha - hectare

ktce – thousand tons of coal equivalent

mln. – million

Mtce – million tons of coal equivalent

NULES - National University of Life and Environmental Sciences of Ukraine

mln.s.m³ – million tons of solid m³

SBF – shelterbelt forests

SF – shelter forests

 $s.m^3 - solid m^3$

th. - thousand

Previous publications by UABio

http://www.uabio.org/activity/uabio-analytics

- 1. *Position Paper N 1* (2012) "Position of bioenergy in the draft updated energy strategy of Ukraine till 2030".
- 2. *Position Paper N 2* (2013) "Analysis of the Law of Ukraine "On amending the Law of Ukraine "On Electricity" No5485-VI of 20.11.2012".
- 3. Position Paper N 3 (2013) "Barriers to the development of bioenergy in Ukraine".
- 4. Position Paper N 4 (2013) "Prospects of biogas production and use in Ukraine".
- 5. Position Paper N 5 (2013) "Prospects for the electricity generation from biomass in Ukraine"
- 6. Position Paper N 6 (2013) "Prospects for heat production from biomass in Ukraine"
- 7. *Position Paper N* 7 (2014) "Prospects for the use of agricultural residues for energy production in Ukraine".
- 8. Position Paper N 8 (2014) "Energy and environmental analysis of bioenergy technologies"
- 9. Position paper N 9 (2014) "State of the art and prospects for bioenergy development in Ukraine"
- 10. Position paper N 10 (2014) "Prospects for the growing and use of energy crops in Ukraine"
- 11. Position paper N 11 (2014) "Prospects of biomethane production and use in Ukraine"
- 12. *Position paper N 12* (2015) "Prospects for the development of bioenergy as an instrument for natural gas replacement in Ukraine"
- 13. *Position paper N 13* (2015) "Analysis of energy strategies of the EU and world countries and the role of renewables in their energy systems".
- 14. Position paper N 14 (2016) "Analysis of tariff setting in the district heating sector of EU countries".

Civic union "Bioenergy Association of Ukraine" (UABio) was established to create a common platform for cooperation on bioenergy market in Ukraine, as well as to provide the most favorable business environment, accelerated and sustainable development of bioenergy. General constituent assembly of UABio was held on September, 25, 2012 in Kyiv. The Association was officially registered on 8 April 2013. Among UABio members there are over 10 leading companies and over 20 recognized experts working in the field of bioenergy. http://uabio.org

